Access this assessment online at: https://edcite.com/liz5xz

1. Early civilizations left enduring legacies that are reflected in the culture and products of the modern Eastern Hemisphere.

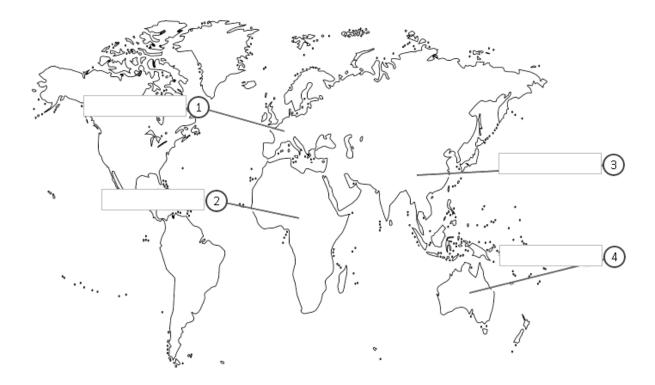
Which early civilization first developed a civil service system, invented gunpowder, and manufactured silk?

- A. MesopotamiaB. ChinaC. IndiaD. Egypt
- 2. Early civilizations modified the physical environment by creating irrigation systems and dams. What was the purpose of these modifications?
 - A. to reduce the animal population
 - B. to create more fertile land for growing crops
 - C. to provide better defense for cities
 - D. to allow for easier travel between cities

Access this assessment online at: https://edcite.com/liz5xz

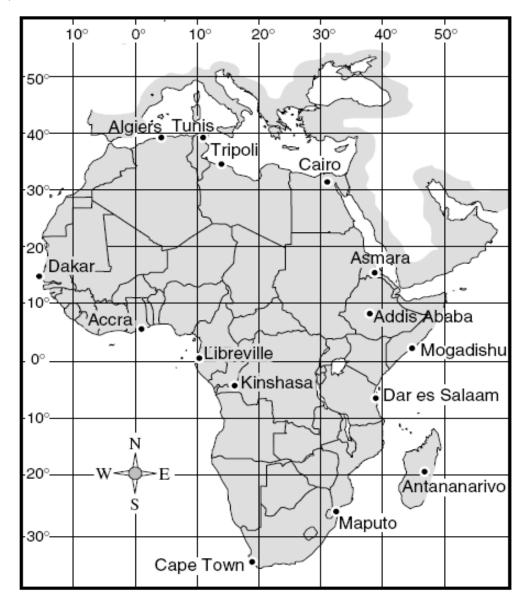
- 3. Label the following continents of the Eastern Hemisphere:
 - Africa
 - Asia
 - Australia
 - Europe

Type the name of each continent in the blank boxes next to the numbers.



Access this assessment online at: https://edcite.com/liz5xz

4. A map of Africa is shown.

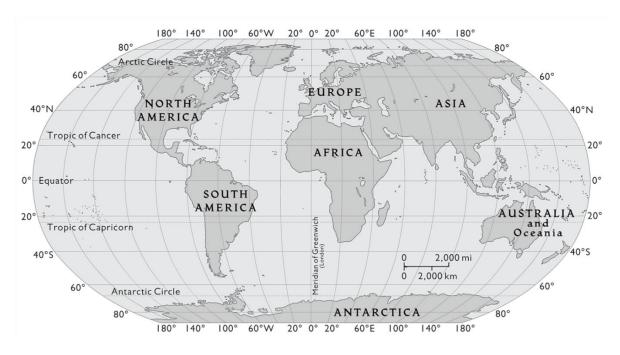


Which city is located near the coordinate point 4° S, 16° E?

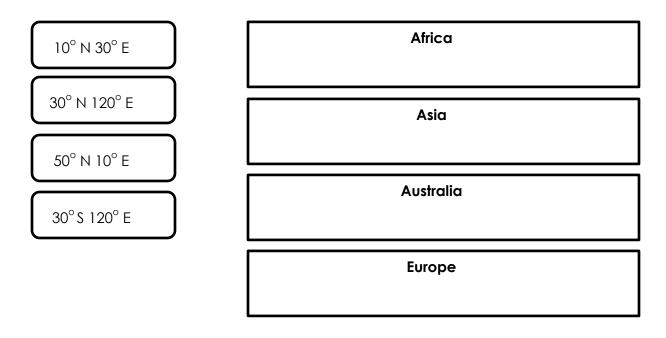
- A. Dar es Salaam
- B. Accra
- C. Kinshasa
- D. Libreville

Access this assessment online at: https://edcite.com/liz5xz

5. A map of the world is shown



Using information on the map above, move the coordinate points to the correct continent in the spaces below.



Access this assessment online at: https://edcite.com/1iz5xz

Answer Key

Question	Content Statement	Answer
1	2. Early civilizations (India, Egypt, China and Mesopotamia) with unique governments, economic systems, social structures, religions, technologies and agricultural practices and products flourished as a result of favorable geographic characteristics. The cultural practices and products of these early civilizations can be used to help understand the Eastern Hemisphere today.	В
2	6. Variations among physical environments within the Eastern Hemisphere influence human activities. Human activities also alter the physical environment	В
3	3. Globes and other geographic tools can be used to gather, process and report information about people, places and environments. Cartographers decide which information to include and how it is displayed.	See Below
4	4. Latitude and longitude can be used to identify absolute location.	С
5	4. Latitude and longitude can be used to identify absolute location.	See Below

3. Correct Answers

1) Europe 2) Africa 3) Asia 4) Australia

5. Correct Answers

Africa - 10° N 30° E Asia - 30° N 120° E Australia - 30° S 120° E Europe - 30° S 120° E

Note: The order of answer choices will vary in the online version.